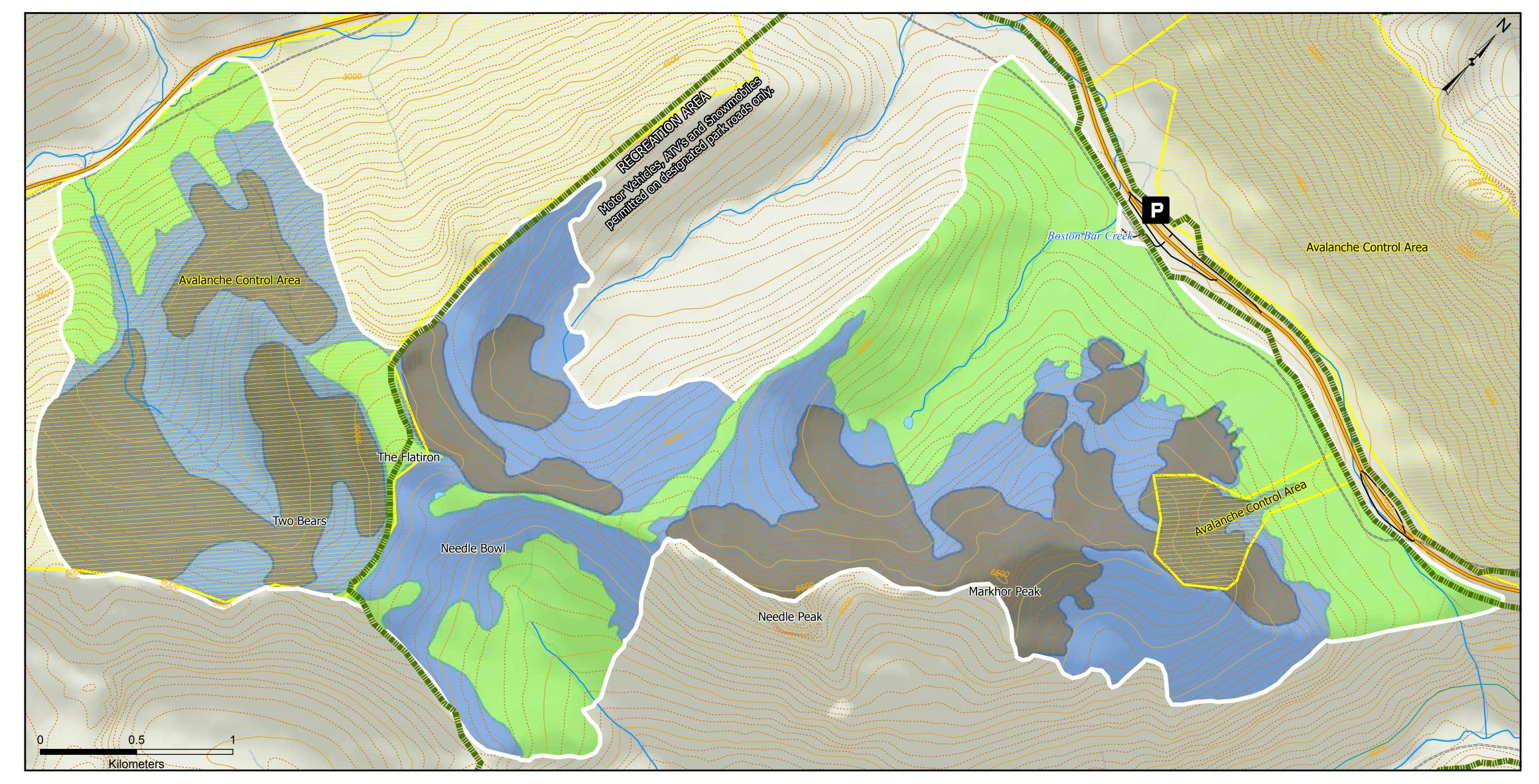
YOU ARE HEADING INTO TERRAIN

1. What type of terrain are you heading into?



AVALANCHE TERRAIN RATINGS

SIMPLE

Exposure to low angle or primarily forested terrain. Some forest openings may involve the runout zones of infrequent avalanches. Many options to reduce or eliminate exposure.


CHALLENGING

Exposure to well defined avalanche paths, starting zones or terrain traps; options exist to reduce or eliminate exposure with careful route finding.

Glacier travel is straightforward but crevasse hazard may exist.

COMPLEX

Exposure to multiple overlapping avalanche paths or large expanses of steep, open terrain; multiple avalanche starting zones or terrain traps below; minimal options to reduce exposure. Complicated glacier travel with extensive crevasse bands or icefalls.



2. What is the Avalanche **Danger Rating today?**

Where can I access today's forecast? avalanche.ca/cac/bulletins >> South Coast Inland or



3. What does the Avaluator recommend?

Combine the danger and terrain ratings on the Avaluator chart to manage risk.

EXTREME

CONSIDERABLE

MODERATE

LOW

HIGH

danger

01

bulletin

public t www

to

DAN Refer ratings

σ

S

Anomalies in terrain and avalanche conditions

may exist. Users of the AVALUATOR[™] assume

their own risk. © 2010 Canadian Avalanche Centre

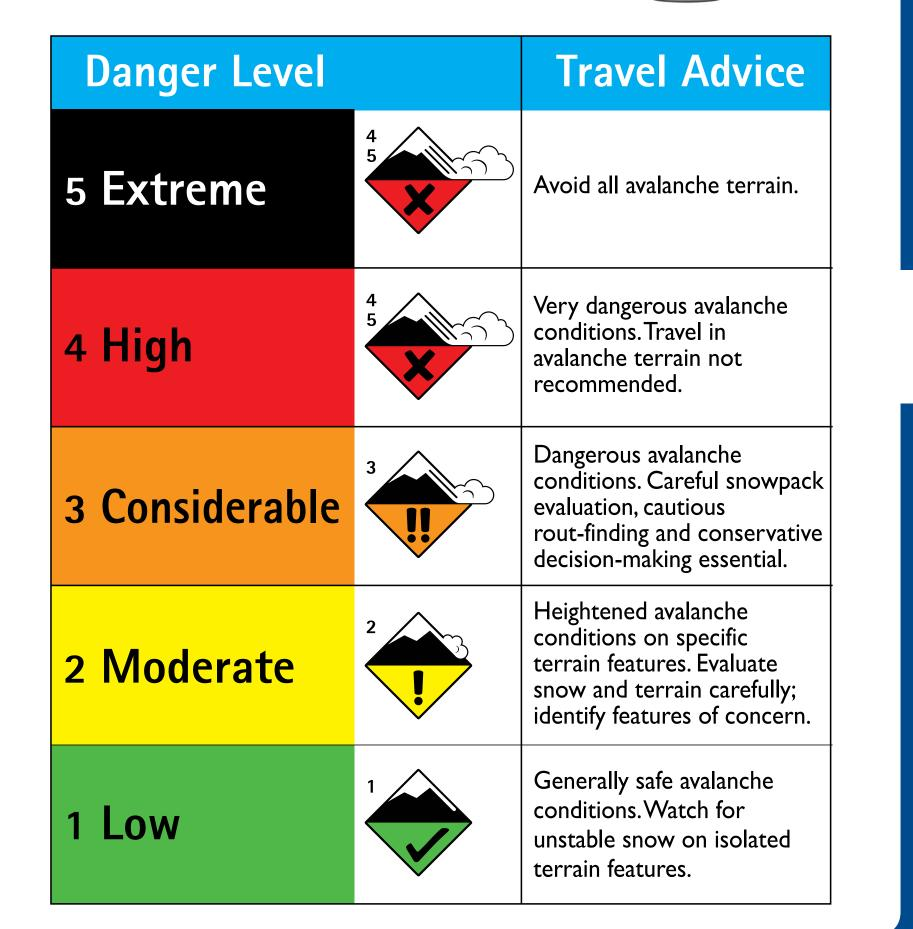


• Have you told a responsible person your trip plans?

- Is everyone in your group properly dressed and equipped with a transceiver, probe and shovel?
- Do you have any backcountry knowledge or avalanche awareness training?







Remember to verify all information used during the trip planning stage at the trail head. Confirm that the trip decision is still within the comfort zone and skill level of your group.

NOT RECOMMENDED - Conditions are primed for avalanche accidents. Even careful lecisions can result in serious accidents. Backcountry travel under these conditions is not ommended without professional-level safety systems and guidance

uman or natural triggers. Advanced avalanche skills are recomn r safe backcountry travel under these conditions

XTRA CAUTION - Accidents are frequent and are likely to occur with

AUTION - These conditions are appropriate for informed backcountry travel in avalanche terrain. Always watch for isolated slabs and be especially careful if the valanche bulletin mentions deep or persistent instabilities.

SIMPLE CHALLENGING COMPLEX **AVALANCHE TERRAIN RATING** Terrain definitions available at www.avalanche.ca *Use elevation specific danger rating **Use highest danger rating



Warning: Mountain travel is dangerous –hazards exist. Spotting hazards and assessing their risk is your responsibility. Decision guides like the Avaluator cannot eliminate these hazards, but will help you understand and manage them. The Avaluator is no substitute for training, experience, and choosing skilled and responsible travel partners. Use the Avaluator and the information on this sign at your own risk. Travel the back country at your own risk.

Terrain Assessment Maps Warning: This map is illustrative only and should not be used to determine precise routes or location of features. The terrain ratings shown are an approximation and may assist with trip planning. Use the information provided on this map at your own risk. Because of scale some of the areas classified have been generalized. For high resolution interactive digital maps check out the Online Trip Planner at www.avalanche.ca/cac