Thompson River District

MANAGEMENT DIRECTION STATEMENT

October, 1999





Ministry of Environment Lands and Parks BC Parks Division



Ministry of Environment, Lands and Parks BC Parks Headquarters 2nd Floor, 800 Johnson Victoria, BC V8V 1X4 Phone: (250) 387-5002 Fax: (250) 387-5757

APPROVALS

KAMLOOPS GOAL 2 PROTECTED AREAS MANAGEMENT DIRECTION STATEMENTS - GOAL 2 BINDER APPROVALS PAGE

Forward

This binder contains 32 management direction statements developed under the direction of the Kamloops Land and Resource Plan Implentation Table and BC Parks. The government designated these protected areas in May, 1996. The 32 management direction statements provide strategic direction for these protected areas. Protected areas' roles, strategies and objectives will not change extensively over time. Management actions, implemented through operations plans, however, will change as priorities, funding and support resources come available.

- □ Adams Lake Park
- Adams Lake Marine Park Poplar Point
- □ Adams Lake Park Spillman Beach
- □ Banana Island Park
- Bedard Aspen Park
- □ Blue River Black Spruce Park
- □ Blue River Pine Park
- Caligata Park
- □ Chu Chua Cottonwood Park
- Eakin Creek Canyon Park
- Deadman Hoodoos Park Skookumt Site
- Eakin Creek Canyon Park
- Eakin Creek Floodplain Park.
- Epsom Park.
- □ Finn Creek Park.
- Greenstone Mountain Park.
- □ Harbour Dudgeon Park.
- □ Harry Lake Aspen Park.

Approved by:

Monty Downs

Monty Downs District Manager Thompson River District

Date: <u>99/11/30</u>

- □ Hiuihill Creek Park.
- □ Lac Le Jeune Park.
- □ Monte Creek Park
- ☐ Mount. Savona Park
- □ Mud Creek Delta Park
- □ North Thompson Islands Park
- □ North Thompson Oxbows East Park
- □ North Thompson Oxbow Jensen Park
- □ North Thompson Oxbow Manteau Park
- Deainted Bluffs Park
- □ Pritchard Park
- D Pyramid Creek Falls Park
- □ Tsintsunko Lakes Park
- □ Wallachin Oxbows Park
- \Box Wire Cache Park

<u>Denis O'Gorman</u>

Denis O'Gorman Assistant Deputy Minister Parks Division

Date: <u>99/12/29</u>

Table of Contents

I.	Introduction			
	A.	Setting and Context	1	
II.	Protected Areas Values1			
	А.	Conservation	1	
	В.	Recreation and Tourism	1	
	C.	Cultural Heritage	1	
	D.	Significance in the Protected Areas System	1	
III.	Other Land Uses and Interests			
	А.	Existing Tenures	3	
	В.	Adjacent Patterns of Land Use	3	
	С.	First Nations Interests	3	
	D.	Other Agency Interests	3	
	Е.	Private and Public Stakeholder Interests	3	
IV.	Management Issues and Concerns			
	А.	Integration With Other Land Use Planning Processes	3	
	B.	Consultation and Future Planning		
	C.	Role of the Park		
	D.	Zoning	4	
	E.	Management Objectives and Strategies		
	F.	Longer Term Issues and Concerns	4	
	G.	Short Term Issues and Concerns		
Арре	endix -	Activity / Use Matrix	7	
Figur				
		ap		
Zonir	ig Map)	5	

Purpose of Management Direction Statements

Management Direction Statements provide strategic management direction for all protected areas that do not have a full management plan. MDS do not negate the need for future, more detailed management plans. Management Direction Statements also describe protected area values management issues and concerns; management strategy focused on immediate priority objectives and strategies; and, directional statements from other planning processes While strategies may be identified in the MDS, the completion of all these strategies is subject to funding and funding procedures. In addition, all development associated with these strategies within the protected area is subject to the BC Parks Impact Assessment Policy.

EAKIN CREEK FLOODPLAIN PARK

MANAGEMENT DIRECTION STATEMENT

I. Introduction

A. Setting and Context

The 126-hectare Eakin Creek Floodplain Park protects a small valley floor floodplain in the North Thompson Uplands ecosection. It is situated 100 kilometers north of Kamloops, and accessed by gravel road off Highway 24, 15 kilometers west of Little Fort.

This protected area was recommended through the Kamloops LRMP process and formally established on April 30th, 1996 as a provincial park through Order-in-Council under the *Park Act*. The park was then designated in Schedule E of the *Park Amendment Act*, 1997.

This Management Direction Statement is intended to provide direction and guidelines for managing Eakin Creek Floodplain Park for the foreseeable future.

II. Protected Area Values

A. Conservation

- valley floodplain in IDFmw with large, old red cedars, cottonwoods; red-osier dogwood, devil's club, oak fern, lady fern
- old-growth Douglas-fir and pine grass, with flat-topped spirea, mahonia, soapberry, saskatoon understory on dry north and south aspects
- extensive low elevation talus slopes with ice caves; rock outcrops
- habitat for cavity-nesters, warblers, American dipper, bats
- well-established populations of wild trout stocks

B. Recreation and Tourism

- viewing, nature study, camping and fishing
- old route of Highway 24, access still available

C. Cultural Heritage

• unknown

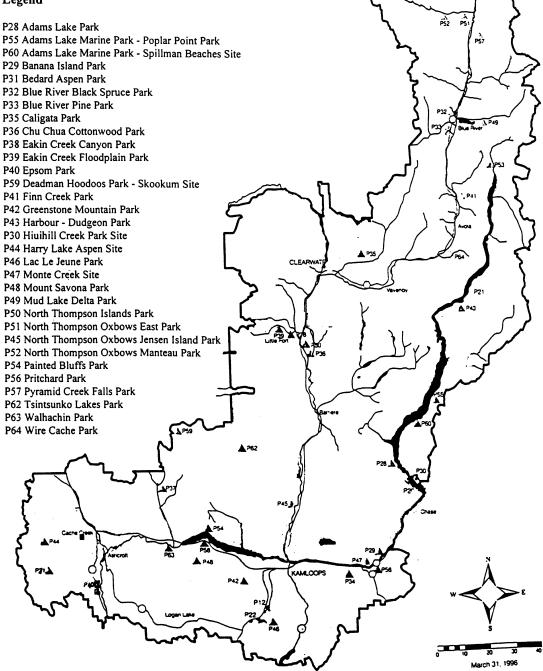
D. Significance in the Protected Areas System

- one of two small protected areas in the Eakin Creek valley (Eakin Creek Canyon Park)
- two small representatives of the IDFmw not found in large protected areas

Figure 1 - Location Map

Kamloops LRMP Goal 2 Protected Areas Location Map

Legend



III. Other Land Uses and Interests

A. Existing Tenures

• Park designation under the *Park Amendment Act* ensures that all existing liens, charges, and encumbrances other than those applying to commercial logging, mining or energy exploration and development will continue to be authorized through issuance of park use permits. This policy recognizes all existing land act tenures, water rights, trapping licenses and other legal tenures and rights.

B. Adjacent Patterns of Land Use

• the surrounding forests are grazed; cattle use the park as a travel corridor

C. First Nations Interests

• Management of the park will require ongoing consultation with the North Thompson Indian Band to incorporate First Nations interests.

D. Other Agency Interests

The Park will be managed in close coordination with various resource agencies, particularly BC Environment and Ministry of Forests.

• trapping, fishing and hunting management - BC Environment

E. Private and Public Stakeholder Interests

• grazing licences in the area

IV. Management Issues and Concerns

A. Integration with Other Land Use Planning Processes

This management statement, future management plans, and all resulting management actions will follow the intent and criteria set out by the Kamloops LRMP for the Eakin Creek Floodplain protected area.

Also the park will be planned and managed in coordination with the Nehalliston Local Resource Use planning process of the Ministry of Forests to ensure compatibility and complementary support for objectives of the protected area and surrounding forest land base.

B. Consultation and Future Planning

Planning and management of the park will conform to the goals, objectives and guiding principles as set forth in the Provincial Protected Areas Strategy. BC Parks is accountable for planning, administration and management of the park through application of the laws, policies and regulations granted under the *Park Act*. BC Parks will coordinate with other agencies, the LRMP table, various public planning groups and First Nations in amending the MDS or developing management plans for all of the new protected areas arising from the Kamloops LRMP.

This Management Direction Statement has been reviewed and approved in principle by the Kamloops LRMP implementation team.

C. Role of the Park

The primary role of Eakin Creek Floodplain Park is to protect the ecological integrity of the river riparian and upland environments at this site. Together with Eakin Creek Canyon Park, this park provides representation of the more humid ecosystem conditions of the North Thompson Uplands. A secondary role of the park is to provide opportunities for the public to view, experience and recreate in this attractive river setting.

D. Zoning

The zoning plan as shown on the adjoining page reflects the intent of the LRMP recommendations for Eakin Creek Floodplain Park. The Park is zoned as **Natural Environment** to maintain the area in a natural condition while allowing some recreational use. Protection may be required for special species and/or habitats.

E. Management Objectives and Strategies

In addition to accepting the basic principles of maintaining existing tenures and rights, the following objectives will direct the short and long-term management of the area:

- to maintain the natural qualities and conditions of the park
- to foster relationships with First Nations through ongoing consultation and discussion of their concerns and views on protected area management and planning
- to maintain the visual, recreational and tourism values
- to discourage the introduction of non-native plant species
- to allow for continued casual recreation use. viewing, nature study, camping, fishing

F. Longer Term Issues and Concerns

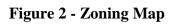
Specific issues that will be considered in the longer term can be highlighted under the following topics:

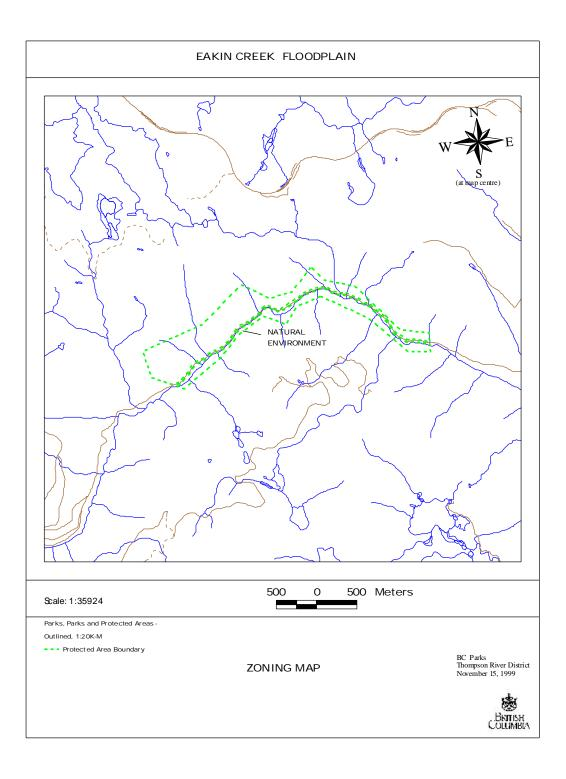
Conservation

- inventory of conservation values
- vegetation management protection of special species and habitats; insect and disease control; fire management; grazing management
- fisheries and wildlife management in conjunction with adjacent land and resource use management activities

Recreation and Tourism

- access management
- recreation use appropriate activities and levels of use
- safety concerns around talus slopes





Culture

- inventory of archaeological sites
- protection of archaeological sites
- recognition of any identified traditional native uses

G. Short Term Issues and Concerns

The following Activity/Use Matrix outlines guidelines for managing uses, activities and facilities in the Park. These guidelines reflect the intent of the LRMP and, in general principle, follow the policies as set out for use and management of provincial park natural environment zones.

Activity/Use Facility	Natural Environment
Hunting	Y
Fishing	Y
Trapping	Y ²
Grazing (domestic livestock)	Ν
Recreational Gold Panning/Rock Hounding	Ν
Utility Corridors	Ν
Communication Sites	Ν
Horse Use/Pack Animals	Y ³
Guide Outfitting (hunting)	Y ²
Guide Outfitting (fishing)	Y ²
Guide Outfitting (nature tours)	Y ²
Guide Outfitting (river rafting)	N/A
Cat-Assisted Skiing	N/A
Ski-Hills	N/A
Heli-skiing	N/A
Heli-hiking	Ν
Tourist Infrastructure - Resorts	N/A
Backcountry Huts / Lodges / Cabins / Guest Ranches	N/A
Water Control Structures	N2
Fish Stocking and Enhancement	N1
Road Access	Y ¹
Off-road Access (snowmobiling)	Ν
Off-road Access (motorized)	Ν
Off-road Access (mechanical activities)	Ν
Motorized Water Access	N/A
Aircraft Access	Ν
Fire Management (Prescribed) Wildlife Management Prevention & Preparedness Prescribed Fire Management	NI
Fire Management (suppression)	Y
Forest Insect / Disease Control	N1
Noxious Weed Control	Y
Exotic Insect / Disease Control	Y
Scientific Research (specimen collection)	N1
Scientific Research (manipulative activities)	N1

Appendix -Activity / Use Matrix for Eakin Creek Floodplain

Y=allowed, subject to conditions identified in the interim management statement or management plan

N= not allowed

N1=

allowed for expressed management purposes only not normally allowed, but if present at time of PA establishment, will normally be allowed to continue N2=

¹ Road access plan for this area designates open and closed roads
^a By permit only
³ On designated trails only
⁴ On designated lakes only